




**PORT** 

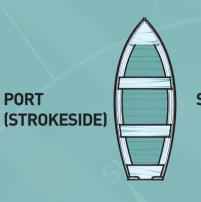












**STARBOARD** (BOWSIDE)

**STERN** 

#### **GENERAL PRINCIPLES**

#### **IN GENERAL**

Boats must stay close to the shore line with the bank on their starboard side.

Always go counter clockwise.

Boats can use other lines with caution.

#### **GIVE WAY**

Overtaking vessel has a legal obligation to keep clear.

Give way to boats on your starboard side.

Powered vessels give way to all vessels.

Human powered vessel give way to all sailing vessels.

#### **APPROVED EVENTS**

May implement competition rules which may vary slightly to this guide.

For further guidance refer to Part 5, Rules of preventing collisions on the lake, Lakes Ordinance 1976.

### **CAUTION**

#### → Crews crossing to Black Mountain

- Peninsula must give way.
- → Boats proceeding from Kurrajong Point to GIVE WAY to traffic traveling North along Tarcoola Reach.



YARRAMUNDI REACH

NURSERY BAY

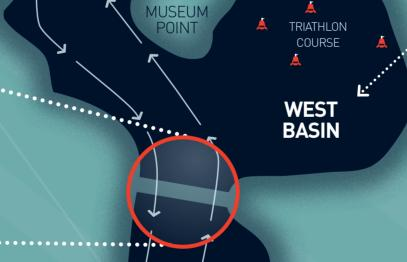
TRIATHLON **WEST** COURSE YARRALUMLA BEACH **SPINNAKER** BLUE GUM POINT

SPRINGBANK





COMMONWEALTH **AVENUE BRIDGE** 



REGATTA POINT

**CENTRAL** 

**BASIN** 

**COMMONWEALTH PARK** 

## **CAUTION**

- **EAST BASIN** → Keep well to your Starboard side.
- → Powerboats to minimize wash.

**KINGSTON HARBOUR** 

**JERRABOMBERRA CREEK** 

- → Area of multiple uses, take care when entering.
- → Crossing traffic.

**EAST** BASIN

**MOLONGLO** 

**RIVER** 

# COMMONWEALTH PLACE JETTIES

**KINGS PARK** KINGS AVENUE

BRIDGE

ASPEN ISLAND

#### CAUTION

#### **ROWING COURSE**

→ NO ROWING in lane 2.

ACACIA

INLET

- → Boats proceeding to Start/ Scrivener Dam: row in lane 1, following course traffic guideline; coaching boats to minimize wash.
- → Slower boats travelling to Scrivener Dam must give way to faster boats.
- → Lanes 3-7 Traffic moving from start to finish. Powerboats permitted to keep pace with crews doing workloads in this direction.
- → Boats passing behind the finish line area need to GIVE WAY to boats coming down course.
- → Stationary boats on the rowing course must give way.
- > Boats must travel down the course (away from Government House) in lanes 3-7 only. At no time should boats travel in lane 2 unless doing work and accompanied by a coaching boat.

#### CAUTION

#### **BLACK MOUNTAIN PENINSULA**

→ Area of merging traffic, keep to your starboard side.

#### CAUTION **MUSEUM POINT**

- > Area of extreme caution; merging traffic, keep to your starboard side.
- → Traffic from Springbank Island must observe caution moving to the shore.

#### **CAUTION WEST BASIN**

→ Area of multiple uses, take care when entering.

#### **MINIMUM LIGHTING** RECOMMENDATIONS



#### **MOTOR BOATS**

Should have port and starboard lighting and white light visible from 360°.



#### PADDLERS/ROWERS

Should have solid white lights at bow and stern or a flashing white light visible from 360°.



**LIGHTS** 

Should be visible from 1500m in clear conditions.

GREVILLEA BEACH

